
KAW LAKE PUBLIC HUNTING AREA

PUBLIC USE AREAS

Ń

A



LEGEND

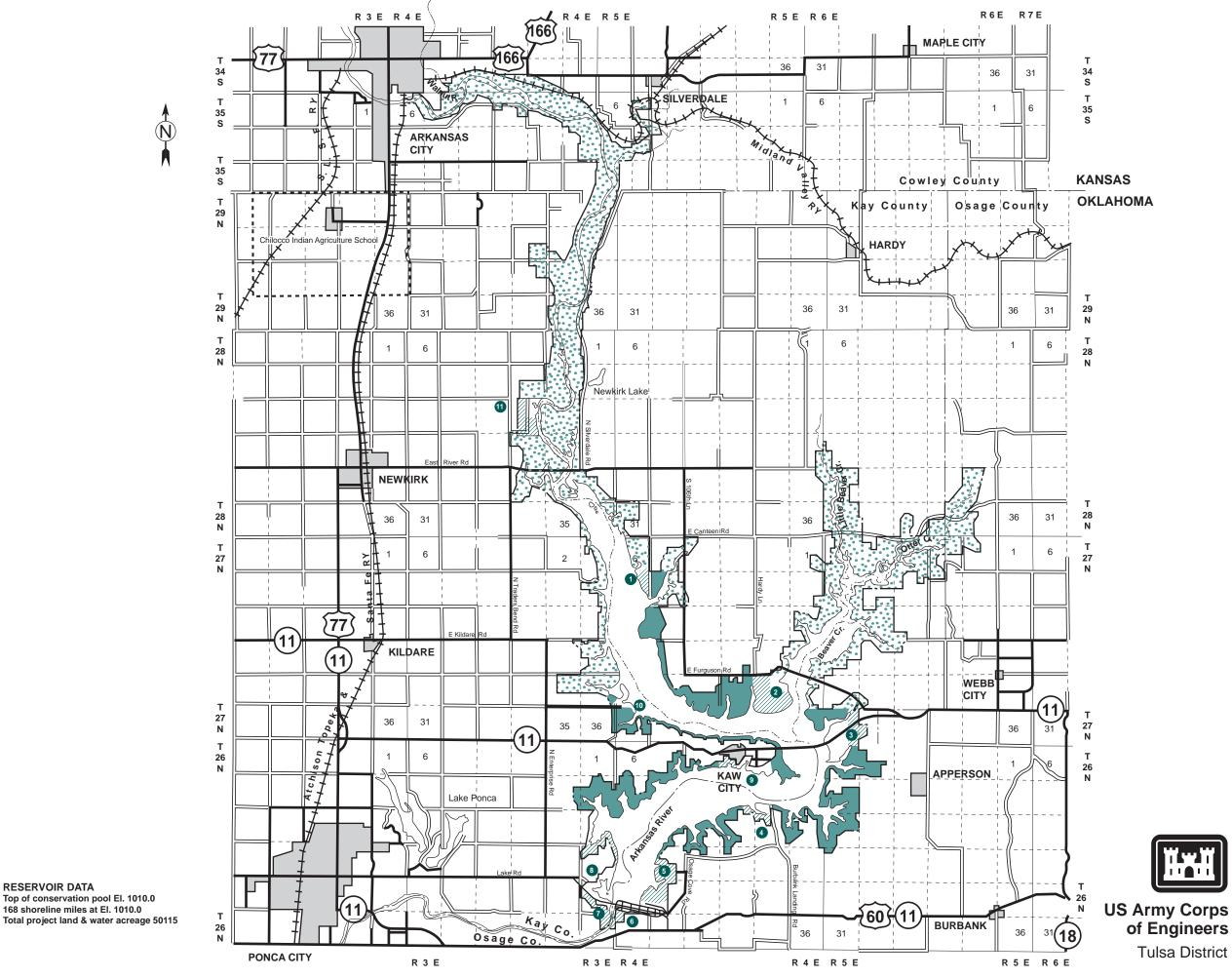


Scale of Miles

RESERVOIR DATA

Top of conservation pool El. 1010.0

168 shoreline miles at El. 1010.0



HUNTING GUIDE

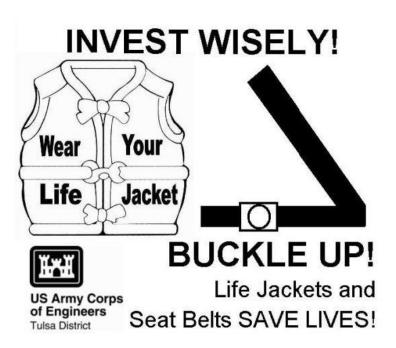
KAW LAKE

Hunting at Kaw Lake is in accordance with applicable federal and state fish and wildlife regulations. Generally, all Corps lands are open to the public for hunting except developed recreational areas and lands around the dam and other structures. Hunters are urged to exercise the basic rules of good sportsmanship, safety, and common sense. Vehicles may be driven only on established roads and camping is restricted to designated sites.

Hunters wishing to obtain current hunting regulations or construct duck blinds on Corps land should reference the current Oklahoma Hunting Guide or contact the Oklahoma Department of Wildlife Conservation, 1801 N Lincoln Blvd, Oklahoma City, OK 73105 (405) 521-2739.

Additional information and copies of regulations governing use of Kaw Lake as outlined in Title 36 Code for Federal Regulations may be obtained at the Kaw Lake Office, (580) 762-5611.

Visit the Tulsa District internet at www.swt.usace.army.mil



RESTRICTED HUNTING

As the result of cooperative arrangements between the Oklahoma Wildlife Conservation Commission and the Tulsa District Corps of Engineers, several tracts of Corps lands have been made available to sportsmen for restricted hunting. With the exception of the special restrictions outlined below, all provisions of the Oklahoma Hunting Regulations for Corps of Engineers lands are applicable on these areas.

The following areas are open for hunting of all species which may legally be taken during legal open seasons by archery equipment and shotgun with pellets only.

- 1) A 280-acre unit in the Trader's Bend Area.
- 2) A 320-acre unit in the Sarge Creek Area.
- 3) A 220-acre unit in the Burbank Landing Area.
- September through 15 February.
- 6) A 186-acre unit south of Camp McFadden and north of a housing addition.

The following areas are open for hunting of all species which may legally be taken during legal open season by archery equipment only.

- 1) A 400-acre unit in the Washunga Bay Area.
- December.
- 4) A 60-acre unit south of Kaw City and west of Pioneer Park.

All Kaw Lake Public Hunting Areas are restricted to deer and waterfowl hunting only during deer gun season.

The Eagle View Hiking Trail will be closed during the deer primitive arms and rifle season.



4) A 110-acre unit between the Sandy Park Swim Beach and the Osage Cove. 5) A 100-acre unit in the Bear Creek Cove is open for hunting only from 15

2) A 600-acre unit in the McFadden Cove Area and below the dam embankment access road. (Project has closed a portion of the area due to safety concerns.) 3) A 236-acre unit in the Osage Cove Area is open from 1 December through 31

~ ~ ~ HELP PROTECT OUR PUBLIC LANDS ~ ~ ~